

<u>City Planning Dynamics: A Theoretical Framework of Urban</u> <u>Development Scenario of Belgium Provinces Using Logit Based</u> <u>Cellular Automata</u>

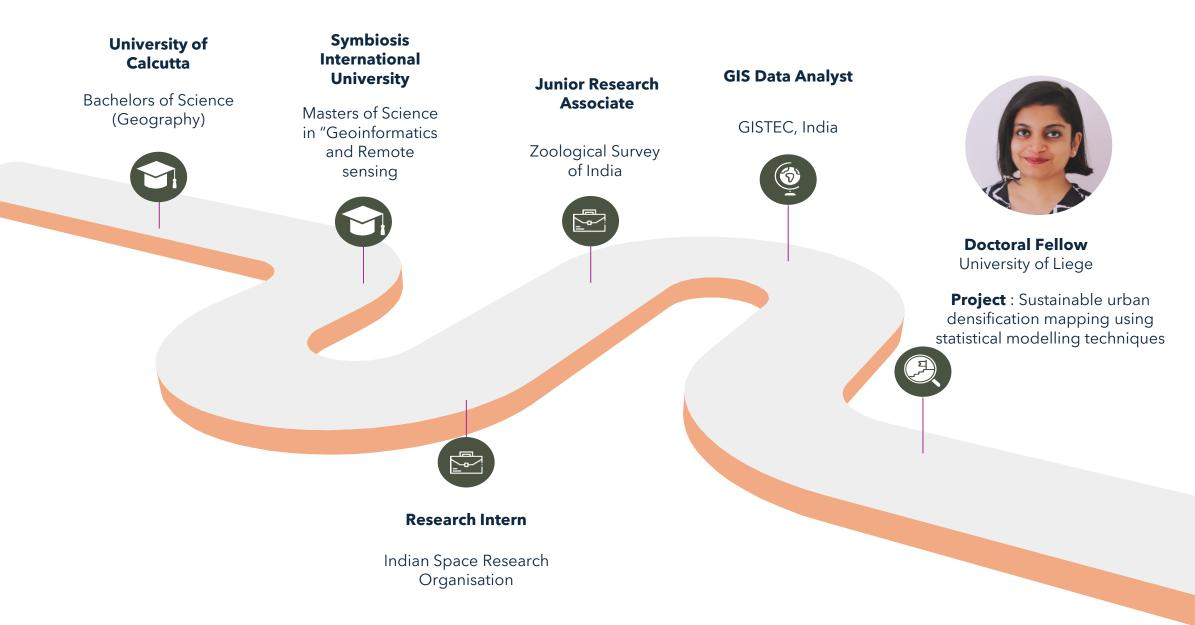
Presented by : <u>Anasua Chakraborty¹</u>,

Co-authors: Ahmed Mustafa², Jacques Teller¹

¹Department of ArGEnCo, University of Liege, Liege, Belgium E-mail: a.chakraborty@uliege.be

> ²The New School University, Urban Systems Lab New York, US E-mail: a.mustafa@newschool.edu





Project Background





Densification as a solution





Construction of new housing units within existing residential areas

More efficient land use by maximizing the utilization of available space

No net land take and maintaining a balance between growing population and housing necessity

Economic opportunities by fostering vibrant urban centers with diverse businesses, cultural institutions, and employment opportunities



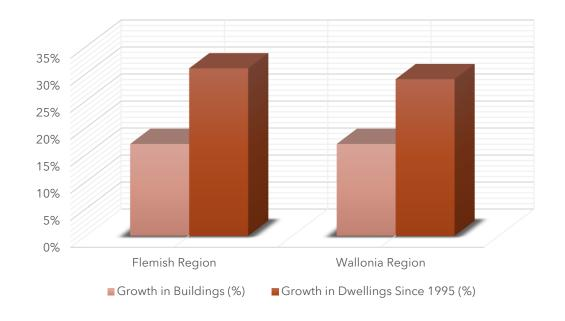
To **understand** the impact of causative **Mapping** the spatio-temporal trend of demand for urban built-up areas. drivers on urban densification To **simulate** futuristic urban To **analyze** the idea of densification as a densification scenario pragmatic solution for 2050 No net land take

Study Area





- 6th most of urbanized countries in the Europe and 22nd most densely populated country in the world.
- The country is governed by three different federal bodies.
- Our area of interest consist of Brabant of Flanders in north, Brussels capital region and Brabant of Wallonia in south.



Methods and Materials

Variable	Name	Туре	Unit	Resolution	Source
UB	Urban Built-up Density	1	m		
Geophysica	ıl Variables		<u> </u>		
X1	Elevation	1	m	a	Planning authority of Wallonia, brussels and Flanders
X2	Slope	1	%	A	Calculated from DEM using geospatial software
Accessibilit	ty Variables	1			
X3	Euclidean distance to Highways	1	m	a	Open Street Maps
X4	Euclidean distance to Primary Roads	1	m	a	Open Street Maps
X5	Euclidean distance to Secondary Roads	1	m	a	Open Street Maps
X6	Euclidean distance to Residential Roads	1	m	а	Open Street Maps
X7	Cost Distance to Railways Stations	1	m	a	Open Street Maps
X8	Euclidean distance to large-sized Cities	1	m	a	Open Street Maps
X9	Euclidean distance to medium-sized Cities	1	m	a	Open Street Maps
Socio-Econ	omic Variables				
X10	Jobs density	1	Num/100m 2	b	Self Calculation based on Belgian Statistical Institute
X11	Population Density	1	Inh/km2	d	Self Calculation based on Belgian Statistical Institute
Policy and	planning variables				•
X12	Zoning status	2	Binary	a	Self Calculation based on Belgian Statistical Institute

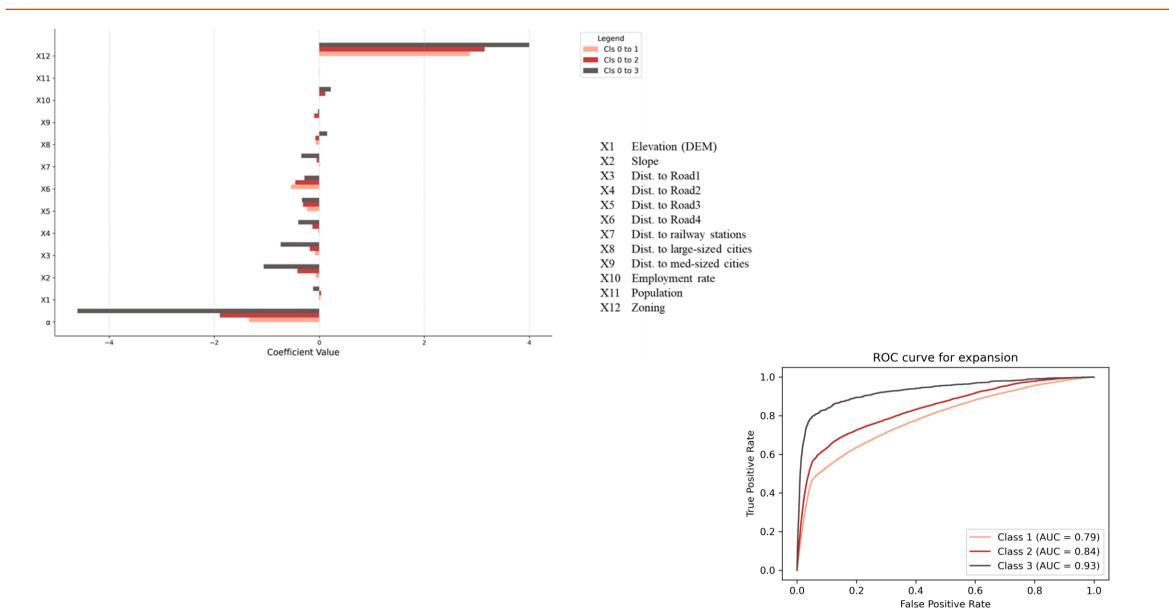
- The independent variables are calibrated using Multinomial logistic regression model (MNL).
- cellular automata model has been used to calibrate the neighborhood interaction based on a push-pull effect.
- Genetic algorithm has been proven to simulate futuristic scenarios more precisely than other commonly used models.

X 1.Continous, 2. Categorical. Y; a. Cell level, b. Municipal level, c. Statistical level, d. Grid level



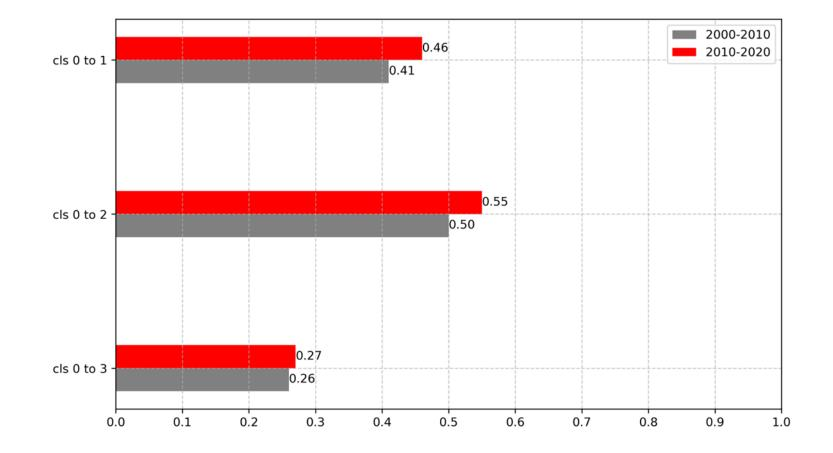
Result : Calibration





Result : Validation

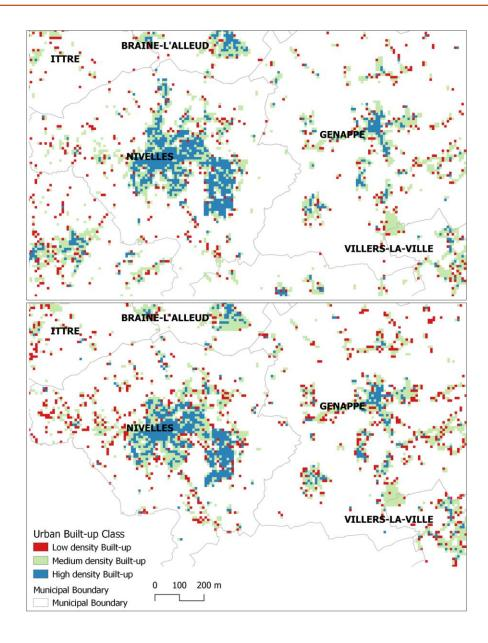




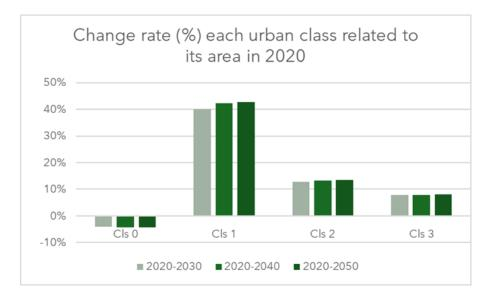
Fuzzy similarity rate between calibration and validation period

Discussion





- This research presents a theoretical framework for modelling urban growth scenarios by utilizing the power of multinomial logit-based cellular automata modelling.
- Three scenarios present divergent ideas for the crossborder scenario of Brabant's future development: BAU, Stop au béton (STOP), and Centralities.
- BAU anticipates urban growth as a continuum of the past pattern of growth.



Going Forward...



1	WHAT
To simulate futuristic urban growth based on historic trend	
Built up as usual scenario and its implication on Land take .	HOW

2	WHAT
Identifying problems of BAU scenarios	
Simulating Stop Concrete scenario as a counterpart of urban expansion .	HOW

3	WHAT
Solution for No net land take	HOW
CENTRAL aims to promote compact, integrated urban centers by 2040 and reduce growth outside of centra	
zones i.e., largely encouraging development in and around the center of cities	



"If we knew what it was, we were doing, it would not be called research, would it?" - Albert Einstein

Thank you for your attention!